Data for effective water management in Myanmar

Dr Robyn Johnston

International Water Management Institute Yangon



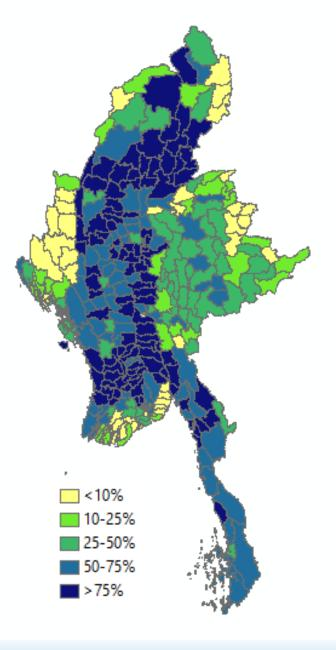
A water-secure world

1. Groundwater data

MOALI - IWUMD - Groundwater Division
IWMI
Dr Len Drury
U Myint Thein
+ multiple partners



Households using groundwater as source of drinking water (2014 census)



International
Water Management
Institute

A water-secure world www.iwmi.org

Affordable small pumps are changing irrigation





India's Food Security Threatened by Groundwater Depletion

If You Think the Water Crisis Can't Get Worse, Wait Until the Aquifers AreDrained



Science India's Groundwater Disappearing at Alarming

Recharge is the critical factor

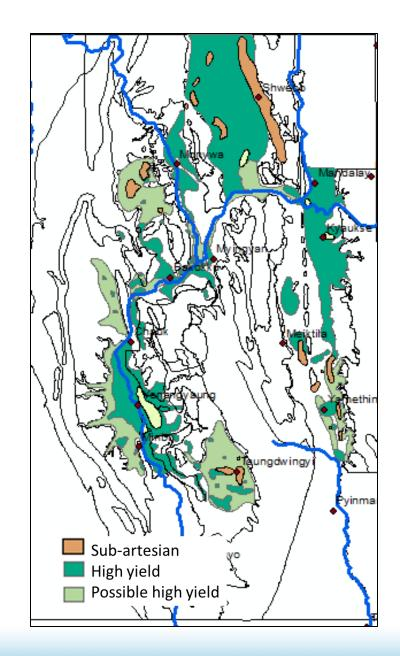
Annual recharge ≥ annual withdrawal = sustainable Annual recharge < annual withdrawal = eventual disaster



Recharge dynamics depend on geology, climate, depth to water table, vegetation, etc

a. Hydrogeology of the Dry Zone

- 1980s Joint study by Rural Water Service and Coffey and Partners (Dr Len Drury)
 - not published
- Revision and update of report with new data
 - Project supported by AWP
 - Publication Sept. 2017
- Detailed analysis and maps for 11 sub-regions
 - Including information on yield, water quality and recharge patterns



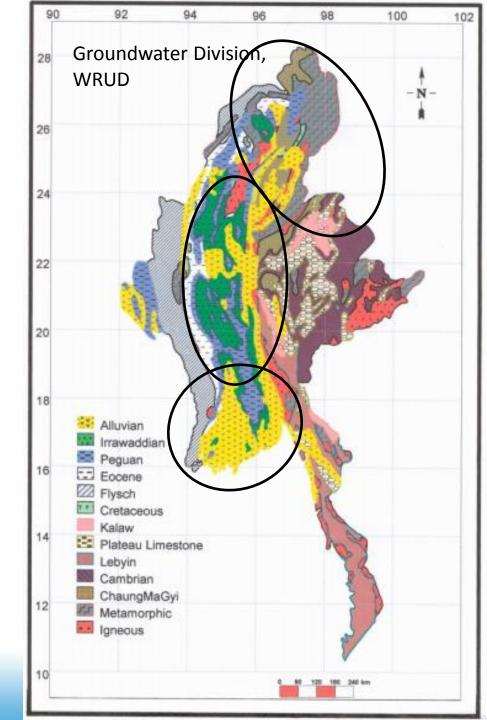


A water-secure world

b. Groundwater inAyeyarwady Basin

- Review for AIRBM SOBA
 - Based on available information
- Different geological contexts
- Uplands complex older geological terrains including limestones, local recharge
- Ayeyarwady River Corridor alluvial system connected to river
- Delta saline intrusion, subsidence, arsenic
- Conjunctive use of surface and groundwater
- Sustainable management





2. WISDM

Water Information System for Data Management

Ayeyarwady Integrated River Basin Management Program
National Water Resources Committee
+ multiple partners



Myanmar WISDM

NATIONAL WATER RESOURCES COMMITTEE

MYANMAR WATER INFORMATION SYSTEM



DATASET

DOCUMENT HUB

PARTNERS

MAPPING PORTAL



0 0 0 0 0 0

Welcome to Myanmar Water Information System for Data Management

The Myanmar WISDM is being developed by the International Water Management Institute (IVMI) under the auspices of the Myanmar National Water Resources Committee (NWRC). The data portal will provide access to a wide range of spatial data and other information relevant

Myanmar WISDM will include

- Database of water-related, spatial & non-spatial, datasets, including time series data
- An online visualization/mapping tool to view and query data
- Facilities for partner organizations to upload and download datasets (subject to permission of the owner of the data)
- Knowledgebase repository for easy access to relevant literature.

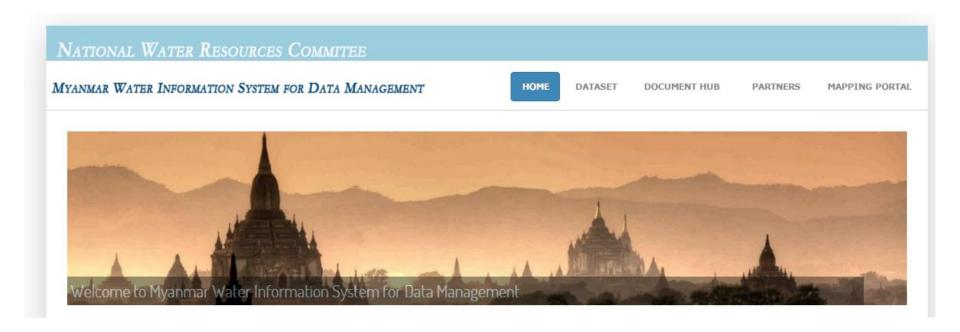
Search Database	
Search this site	
Search	

User	Login
	0

WISDM - Data portal

- Database of water-related, spatial & non-spatial, datasets, including time series data to support AIRBM State of Basin Assessment -
 - shared information base for planning and management for diverse stakeholders and sectors
- Facilities for partner organizations to upload and download datasets (subject to permission of the owner of the data)
- Standards and formats for shared data
- An online visualization / mapping tool to view and query data
- Knowledge base (document hub) for easy access to relevant literature.
- NWRC is owner and custodian
- IWMI provides technical support to construct and maintain
- WISDM will merge into AIRBM Hydroinformatics Center when it comes online





Please join us as a WISDM partner

Dr Robyn Johnston <u>r.johnston@cgiar.org</u>
Prof.Dr. KhinNiNiThein <u>aiweb.lead@gmail.com</u>

International Institute A water-secure world